2020 Campus Master Plan





November CCRC Meeting

AGENDA

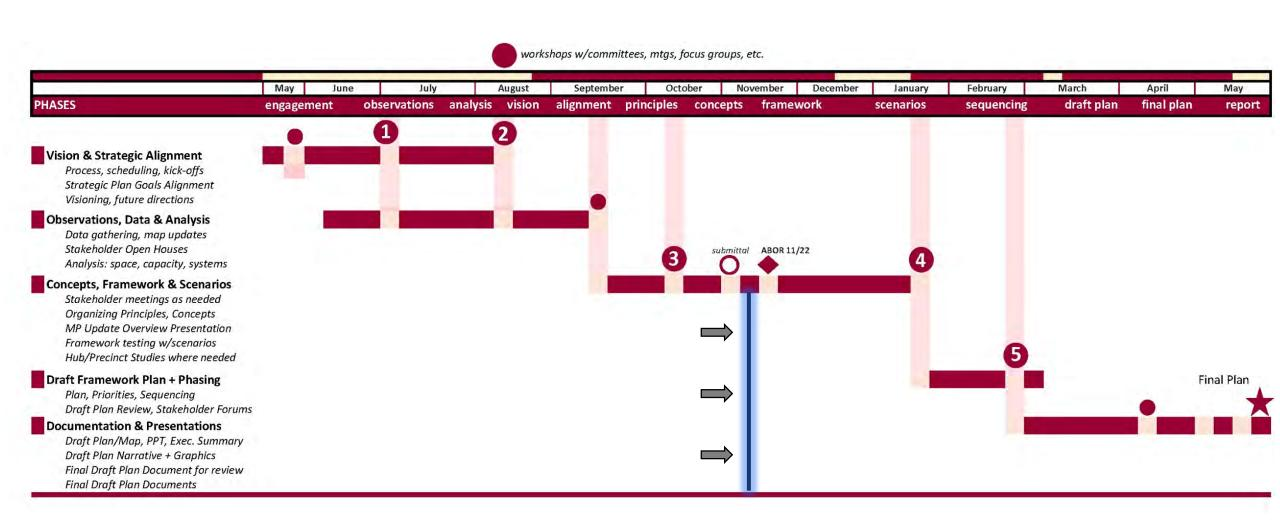
- 1. Schedule and Engagement
- 2. CCRC September Recap
- 3. October Neighborhood Open House Recap
- 4. Neighborhood Feedback
- 5. Campus-wide Open House
- 6. Next Steps

Schedule and Engagement Overview

University of Arizona 2020 Campus Plan Update



2020 Campus Master Plan Schedule



Stakeholder Engagement

3
Workshops

19 Focus Groups (part of 1 or more meetings)

400+ Participants

1

Campus-wide
Open House

4000+ Dots (1 Dot=1 comment)

210 Participants

400 Cookies

1 + 1

CCRC Meeting

Neighborhood Open House

450+ Dots (1 Dot=1 comment)

10 Neighborhood Associations

32 Neighbors



CCRC September

University of Arizona 2020 Campus Plan Update





CCRC September Meeting







October Neighborhood Open House

University of Arizona 2020 Campus Plan Update





October Neighborhood Open House



October Neighborhood Open House



Neighborhood Feedback


University of Arizona 2020 Campus Plan Update




Input Boards

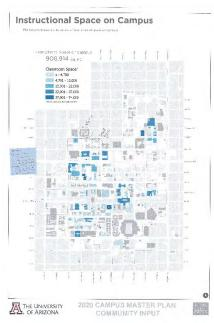
- Where do you Live?
- South of Campus & 6th Street
- North of Campus & Speedway Blvd.
- Transportation & Connectivity
- Gateways & Wayfinding
- Residence Life on Campus
- Campus & Community Assets
- Instructional Space on Campus
- Research Space on Campus
- West Campus & Housing

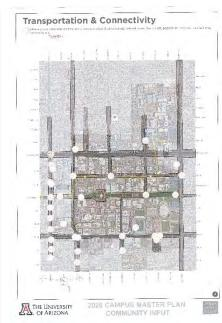


















Where do you live?


September CCRC 15

October

Neighborhood 17

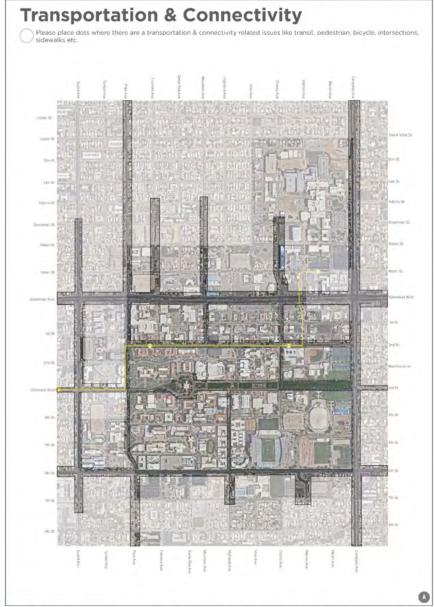
Open House

Total – 32 Participants



Transportation & Connectivity

- Need improvement at intersections
- Need for ped/bike safety analysis
- Need to make it easier for students to not need a car










Gateways & Wayfinding

- Need to create a better sense of place
- Better signage at corners
- Improve campus edge conditions










North of Campus & Speedway Boulevard

- Underpass for pedestrians and bikes are good –
 safety
- Cherry Ave. is undefined as an entrance –
 seems like using the 'back door'.
- Speedway is greatly restricted and unsafe
- SunLink is a wonderful addition










Residence life on Campus

Key Takeaways:

Add living spaces on campus.










Campus & Community Assets

Key Takeaways:

Total 105 dots

- Major Destinations:
 - Centennial Hall
 - Student Union Memorial Center
 - Arizona Stadium
 - Helen P. Schaefer Poetry Center










West Campus and Housing

- Close University Blvd. from Park Ave. to Euclid Ave. for vehicular traffic
- Make pedestrian crossings better
- Increased traffic through West university causes bike/ped conflicts










South of Campus & 6th Street

- Quality mixed use development
- 6th street road diet
- Need appropriate height and use transitions









Overall Feedback

- Campus Edge/off-campus transportation, housing, bike/ped systems
- Safety and Security for bike/ped
- Neighborhood Etiquette & Sustainability Education
- On-Campus Student Housing Policy & Planning
- Specific Street Conditions

Neighborhood Feedback Summary

September CCRC Meeting

```
200+ Dots
(1 Dot=1 comment)
80 Sticky Notes Comments
15 Participants
```

October Neighborhood Open house

```
250+ Dots
(1 Dot=1 comment)
60 Sticky Notes Comments
17 Participants
```



32

Total Participants

September CCRC SWOT Exercise

- Strengths
 - Main Mall/Old Main
 - Main Gate
 - Community Garden
 - Weakness
 - Park Avenue
 - Gateways along Speedway Blvd. /Park Ave.
- Opportunities
 - North Edge along Banner Health
 - East Gate
 - Surface Parking Lots in Planning Boundary
- Threats
 - Intersections along Speedway Blvd./6th St.



October Campus-wide Open House

University of Arizona 2020 Campus Plan Update



October Campus-wide Open House





How do you get to Campus?



31.42%



11.42%



4.32%



6.11%



1.2%



38.73%

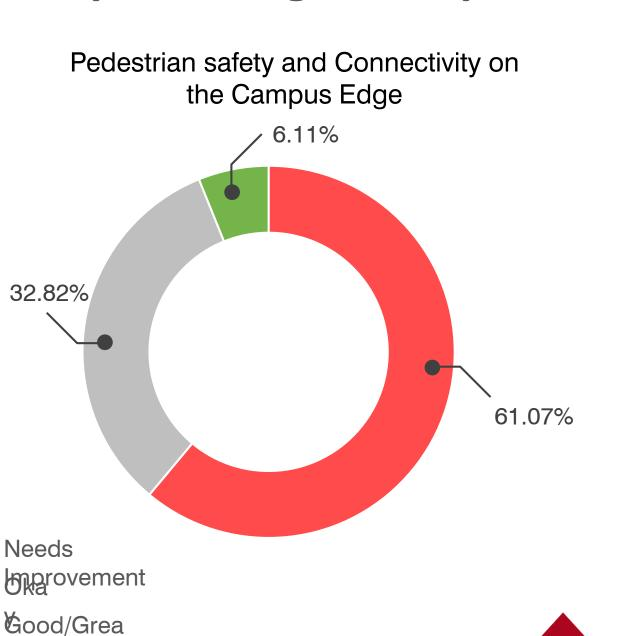


6.3%

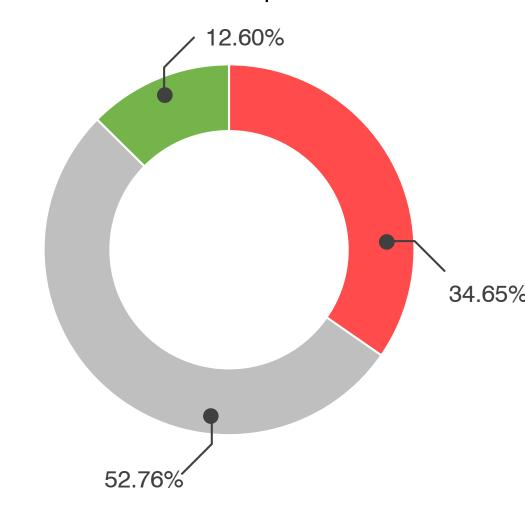


0.5%

Campus thoughts on pedestrian safety/connectivity



Pedestrian safety and Connectivity inside Campus



One Big Change to Campus – What would it be?

- Innovative ways to move people across campus
- More bike/ped zones
- More shade

- More pathways
- Better outdoor spaces with art

Next Steps

University of Arizona 2020 Campus Plan Update





Framework

Campus Systems

6.11%

32.82%

Needs Improvement

Okay

Good/Great

- **Campus Gateways**
- **Campus Corridors**
- Campus Character & Experience

61.07%

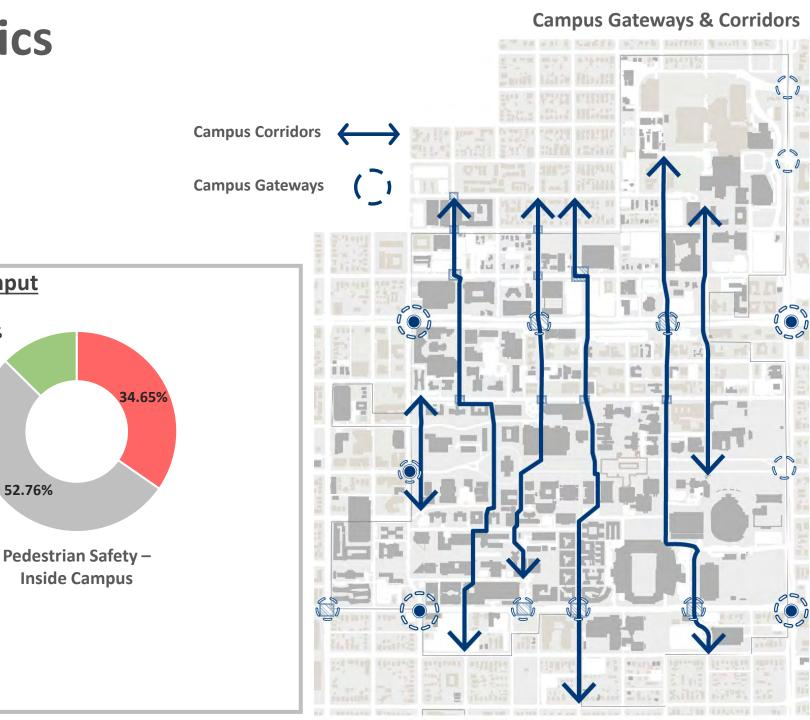
Pedestrian Safety -

Campus Edge

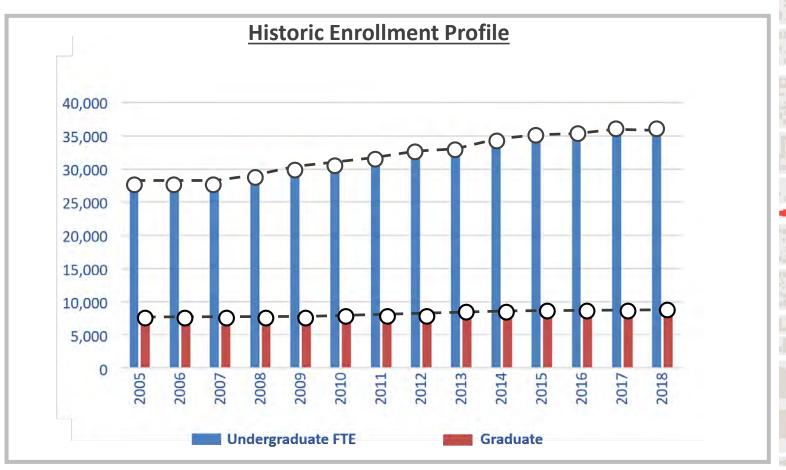
Campus Open House Input

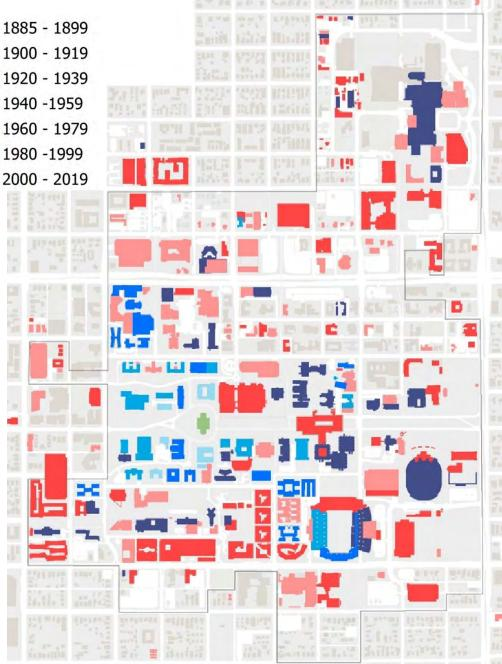
12.60%

52.76%



- (2) Managing Enrollment, Physical Assets & Programs
 - Campus infrastructure and evolving trends
 - Campus-wide program alignment
 - Keeping up with changing enrollment profiles





- 3 Instructional Space
 - Distribution of instructional space
 - Alignment of instructional space to campus movements
 - Flexible and adaptable pedagogy needs



Flexible and Adaptable Instruction and Pedagogy

Instructional Space Distribution Total Instructional Space Area (ft2) ≤ 2,250 ≤ 5,000 ≤ 7,500 $\leq 10,000$ ≤ 18,500 ≤ 37,000 ≤ 67,000

4 Research Space


- Distribution of research space and campus movement
- Evolving research needs and flexible facilities
- Inconsistency of format, quality, and conditions of research space



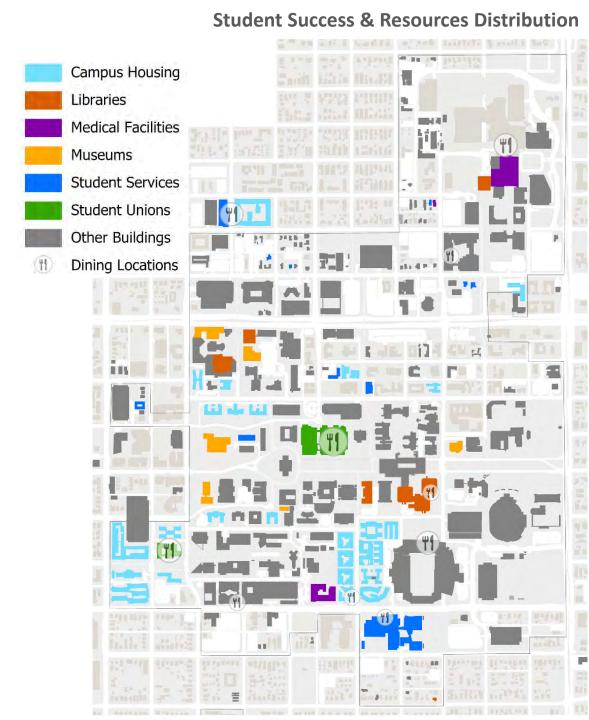
Enhanced Research Facilities on Campus

Research Space Distribution Total Research Space Area (ft²) ≤ 3,500 ≤ 9,000 $\leq 14,500$ ≤ 38,000 ≤ 64,000

- 5 Student Success & Resources
 - Enhanced student experience
 - Ease of access to student success and resources



Student Experience & Success by Distributed Resources



Discussion & Comments

University of Arizona 2020 Campus Plan Update



Thank you!

